

GEOLOGIC MAP OF THE MT. VACA 7.5' QUADRANGLE SOLANO, NAPA, AND YOLO COUNTIES, CALIFORNIA: A DIGITAL DATABASE



Qho

Qhly

Qht

Qha

Qhf

Qt

of loose alluvial sand, gravel, and silt. margins of young alluvial fans. of moderately to well-sorted and bedded sand, gravel, silt, and minor clay. and clay that are poorly sorted. Hill and Tolenas Springs in the Fairfield North quadrangle. sand and sandy clay with gravel.

Qf relatively undissected alluvial surfaces; composed of moderately to poorly sorted sand, gravel, silt, and clay. Alluvium, undivided (latest Pleistocene to Holocene) - Alluvial deposits on flat, relatively undissected surfaces Qa that cannot be delineated as individual fans, terraces or basins. Qls Landslide deposits (Holocene and Pleistocene) - Includes debris flows and block slides. Tehama Formation (Pliocene) - Volcaniclastic pebble- to cobble-conglomerate, tuffaceous sandstone, siltstone, and claystone of continental origin. Gravels dominated by well-rounded clasts of andesite. Unit contains white ash tuff and tuff-breccia. Putah Tuff member (Pliocene) - Water-laid tuff and tuffaceous sandstone near the base of the Tehama Formation. This unit has yielded a radiometric age of 3.3 ± 0.1 Ma (Miller, 1966) Neroly sandstone (late Miocene) - Bluish-gray, fine- to medium-grained lithic sandstone, tuffaceous sandstone, and light-gray, white-weathering tuffaceous shale. Putnam Peak Basalt (Miocene) - Olivine-bearing basalt flow. Columnar jointing weakly developed locally. Correlated with the Lovejoy Basalt of the Sierra Nevada (Durrell, 1959; Siegel, 1988) based on geochemical similarities, indicating that it is the distal remnant of extensive flood basalts that extended from the Sierra Nevada to the Coast Ranges. Recent Ar/Ar analysis has yielded an age of about 16 Ma (Page and others, 1995; Wagner and others, 2000). Markley Sandstone (Eocene) - Brown, micaceous arkosic sandstone. Also contains sandy shale, carbonaceous shales and lenses of conglomerate. Locally exhibits cross bedding, soft-sediment deformation and subaqueous debris flow deposits containing mudstone boulders up to 3 feet in diameter. Quartz grains commonly coated with iron oxide. Nortonville Shale Member of the Kreyenhagen Formation (Eocene) - Light-gray to brownish-gray, thinlylaminated shaly siltstone and concretionary shale, brown mudstone, micaceous lithic sandstone and arkose commonly containing fossil foraminifera. Shales and mudstones are locally glauconitic. In the Vacaville area, a persistant sandstone lens separates the unit into three mappable members. Upper member - Brown mudstone and clay shale, locally carbonaceous. Middle member - Argillaceous feldspathic arkose. Lower member - Mudstone and silty shale containing fossil foraminifera, locally rich in glauconite. Shale (Eocene) - Brown to dark-gray mudstone containing fossil foraminifera, micaceous shale, and sandy shale. Unit contains glauconitic horizons. Previously mapped as the Capay Formation (Weaver, 1949) and the Vacaville Shale (Merriam and Turner, 1937). This unit contains foraminifera and calcareous nannofossils of middle and early Eocene age (Almgren and others, 1988; Prothero and Brabb, 2001; Ristau, unpublished data, 2007). Shale and sandstone (Paleocene) - Brown to brownish-gray shale and sandy mudstone with brown friable thin beds of glauconite-bearing biotite wacke and quartz muscovite sandstone. This unit contains foraminifera of Paleocene age (Graymer, and others, 2002). Basal sandstone member - White, clean mica- and quartz-rich sandstone, cross-bedded in places. Tpus **Great Valley Sequence** Kuss Sandstone (Late Cretaceous) - Brown to brownish-gray, fine- to medium-grained sandstone. Shale (Late Cretaceous) - Brown to gray siliceous shale, contains radiolarians and foraminifera of Late Ksh Cretaceous age (Ristau, unpublished data, 2007). **Forbes Formation (Late Cretaceous)** - Thick beds of fine- to coarse-grained sandstone with shell fragments Kfo grading upward into interbedded siltstone and shale. Guinda Formation (Late Cretaceous) - Thick-bedded to massive sandstone grading upward into siltstone Kg and shale. Funks Formation (Late Cretaceous) - Siltstone and mudstone with thin beds of sandstone. Kf

Sites Formation (Late Cretaceous) - Thick-bedded, laminated fine- to medium-grained sandstone with moderately thick beds of siltstone. Yolo Formation (Late Cretaceous) - Moderately thick-bedded, fine- to coarse-grained sandstone, mudstone and micaceous siltstone. Venado Formation (Late Cretaceous) - Massive to thick-bedded, shale-chip bearing sandstone with minor Kv siltstone. North of the Mount Vaca quadrangle at Monticello Dam, this unit includes a basal submarine slump deposit consisting of megabreccia with angular blocks of sandstone and siltstone in a conglomeratic mudstone matrix. Sandstone and shale (Early Cretaceous and Late Jurassic) - Mostly thin-bedded sandstone with interbedded KJgv siltstone, shale, and mudstone. Contains discontinuous beds of conglomerate.

Ridge-forming sandstone beds.

Ks

Kv

MAP SYMBOLS Contact between map units - Solid where accurately located, dashed where approximately located. dotted where concealed. Strike and dip of bedding.


VERSION 1.0

By Mark O. Wiegers¹, Janet M. Sowers², and Robert C. Witter²

> **Digital Database** by:

Carlos I. Gutierrez 2007

1. California Geological Survey 2. William Lettis & Associates, Inc., Walnut Creek, CA



DESCRIPTION OF MAP UNITS

(See Witter and others (2006), for more information on Quaternary units).

Modern stream channel deposits (Holocene <150 years) - Deposits in active, natural stream channels; consists Alluvial fan levee deposits (Holocene < 1,000 years) - Sand and silt overbank deposits along channel

Stream terrace deposits (Holocene) - Stream terraces deposited as point bar and overbank deposits; composed

Alluvium, undivided (Holocene) - Alluvium deposited on fans, terraces, or in basins; composed of sand, gravel, silt,

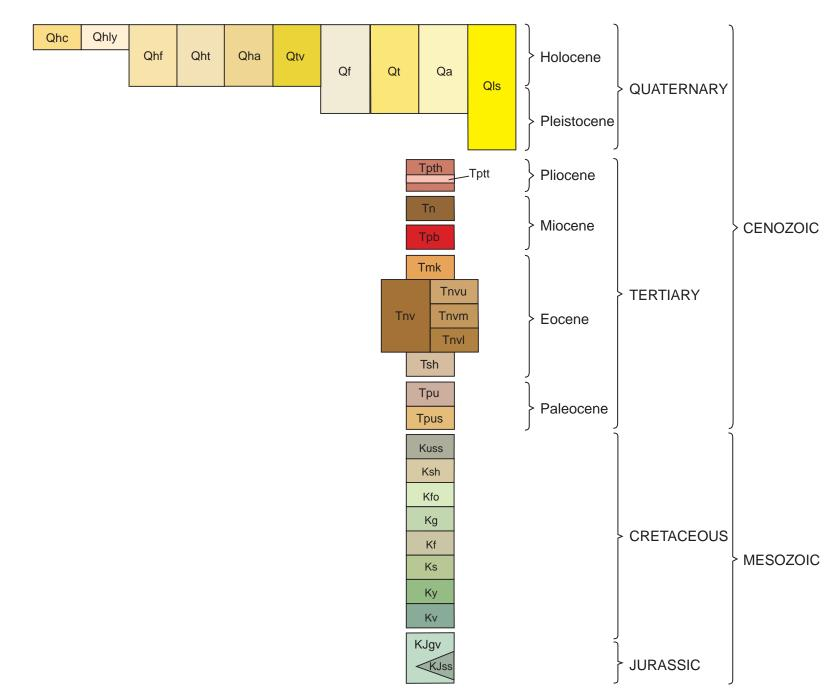
Alluvial fan deposits (Holocene) - Alluvial fan sediment deposited by streams emanating from mountain drainages onto alluvial valleys; composed of moderately to poorly sorted sand, gravel, silt and clay. Travertine (Holocene) - Youthful, vuggy travertine deposits and related calcareous material forming coatings and

crusts in two small stream channels at the top of Gates Canyon. These deposits are similar to larger travertine deposits associated with cold saline springs emanating from Upper Cretaceous rocks at Cement Stream terrace deposits (latest Pleistocene to Holocene) - Deposited in point bar and overbank settings where

deposits might be of late Pleistocene or Holocene age; composed of unconsolidated, poorly sorted, clayey Alluvial fan deposits (latest Pleistocene to Holocene) - Alluvial fan sediment on gently-sloping, fan-shaped,

Landslide - Arrows indicate principal direction of movement.

CORRELATION OF MAP UNITS



References:

Almgren, A.A., Filewicz, M.V. and Heitman, H.L., 1988, Lower Tertiary foraminiferal and calcareous nannofossil zonation of California: an overview: Pacific Section, Society of Economic Paleontologists and Mineralogists, v. 58, p.83-105. Durrell, Cordell, 1959, The Lovejoy Formation of northern California: University of California Publications in Geological Sciences, v. 34, no. 4, p. 193-219.

Graymer, R.W., Jones, D.L., and Brabb, E.E., 2002, Geologic map and map database of northeastern San Francisco Bay Region, Most of Solano County and parts of Napa, Marin, Contra Costa, San Joaquin, Sacramento, Yolo, and Sonoma counties: U.S. Geological Survey Miscellaneous Field Studies Map MF-2403, scale 1:62,500.

Lachenbruch, M.C., 1962, Geology of the west side of the Sacramento Valley: California Division of Mines and Geology Bulletin 181, p. 53-86.

Merriam, C.W., and Turner, F.E., 1937, The Capay middle Eocene of northern California: University of California Publications in Geological Sciences, vol. 24, no. 6, p. 91-113.

Miller, W.L., 1966, Petrology of the Putah Tuff Member of the Tehama Formation, Yolo and Solano counties, California: University of California, Davis, M.S. thesis, 85 p.

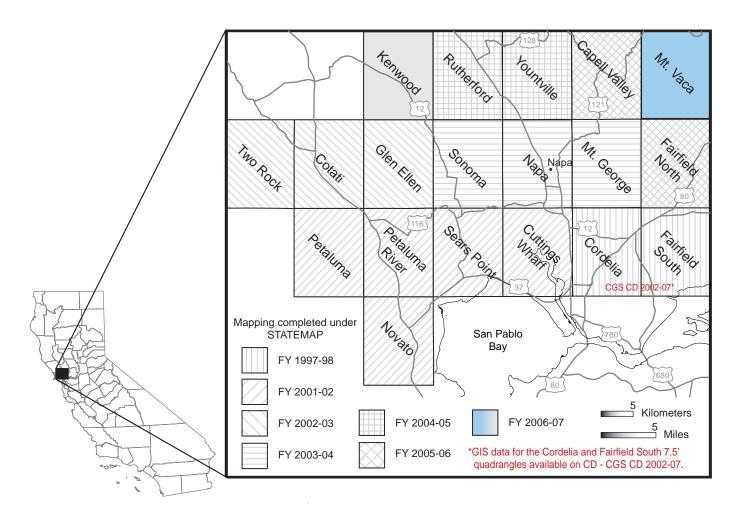
Page, W.D., Sawyer, T.L., and Renne, P.R., 1995, Tectonic deformation of the Lovejoy Basalt, a late Cenozoic strain gage across the northern Sierra Nevada and Diamond Mountains, California, in Page, W.D., leader, Quaternary geology along the boundary between the Modoc Plateau, southern Cascades and northern Sierra Nevada: Friends of the Pleistocene Pacific Cell Field Trip. Prothero, D.R., and Brabb, E.E., 2001, Magnetic stratigraphy of the lower middle Eocene (type Ulatisian) Vacaville Shale, Solano County, California: Pacific Section, Society of Economic Paleontologists and Mineralogists, v. 91, p. 56-64.

Siegel, David, 1988, Stratigraphy of the Putnam Peak Basalt and correlation to the Lovejoy Formation, California: California State University, Hayward, M.S. thesis, 119 p. Sims, J.D., Fox, K.F., Bartow, J.A., and Helley, E.J., 1973, Preliminary geologic map of Solano and parts of Napa, Contra Costa,

Marin, and Yolo counties, California: U.S. Geological Survey Miscellaneous Field Studies Map MF-484, scale 1:62,500. Wagner, D.L., Saucedo, G.J., and Grose, T.L.T., 2000, Tertiary volcanic rocks of the Blairsden area, northern Sierra Nevada, California, in Brooks, E.R., and Dida, L.T., Field guide to the geology and tectonics of the northern Sierra Nevada: California

Division of Mines and Geology Special Publication 122, p. 155-172. Weaver, C.E., 1949, Geology of the Coast Range immediately north of the San Francisco Bay Region, California: Geological Society of America Memoir 35, 242 p., plates 6, 10, scale 1:62,500.

Witter, R.C., Knudsen, K.L., Sowers, J.M., Wentworth, C.M., Koehler, R.D., and Randolph, C.E., 2006, Maps of Quaternary deposits and liquefaction susceptibility in the central San Francisco Bay Region, California: U.S. Geological Survey Open-File Report 2006-1037.



Copyright © 2007 by the California Department of Conservation California Geological Survey. All rights reserved. No part of this publication may be reproduced without written consent of the California Geological Survey.

"The Department of Conservation makes no warranties as to the suitability of this product for any given purpose."

